
Hideaway Beach North Beach Project



CEC File No. 10.175 February 1, 2011

INTRODUCTION

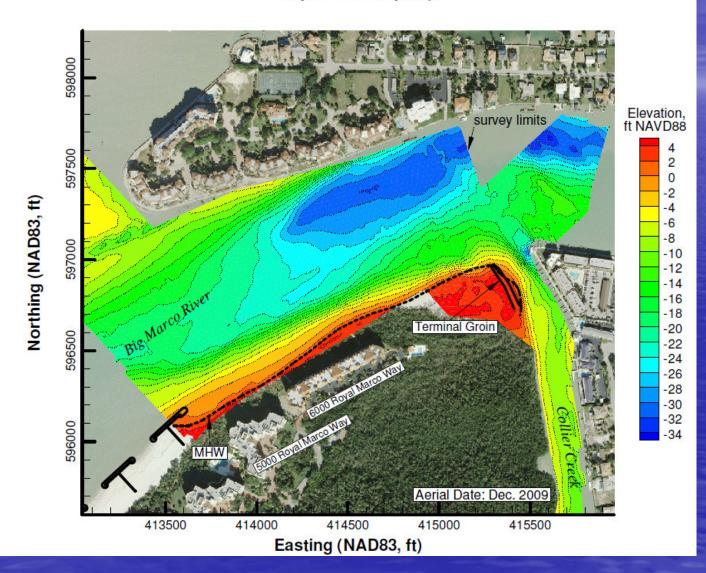
- Emergency Structure Project Recap
- Long-Term Project
- Synergy with Collier Creek Dredging Project

EMERGENCY STRUCTURE PROJECT RECAP

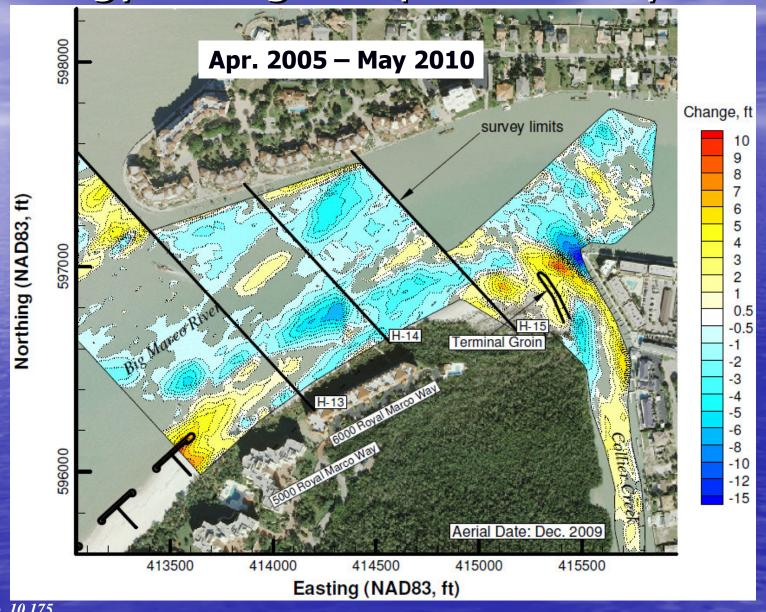
- Completed Data Collection
- Updated Shoreline Erosion Analysis
- Performed Preliminary Design
- Prepared and Submitted ERP Application

Topographic & Bathymetric Survey





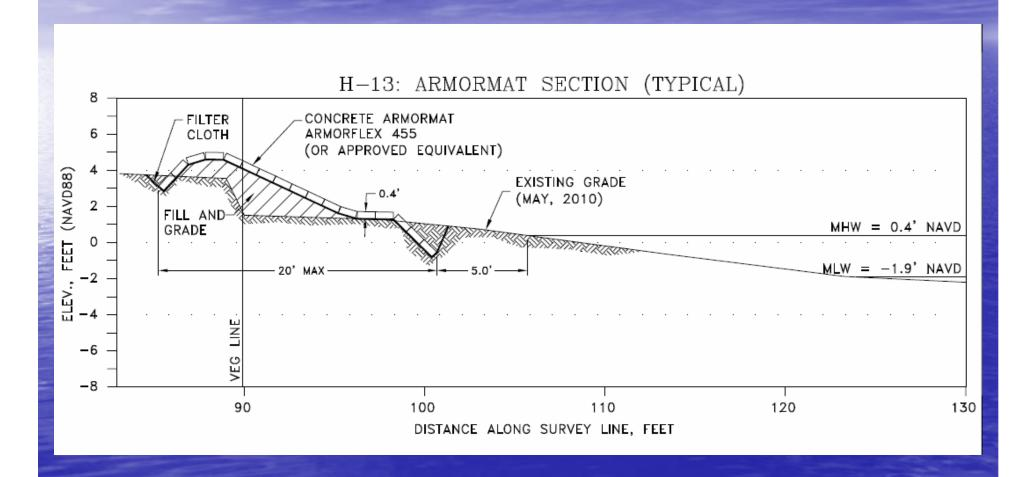
Morphology Changes: Apr. 05 – May 10



Preliminary Design



Alternative Design



Agency Opposition

- DEP-Ft Myers elevated project to DEP-Talla
- DEP-Talla staff perceived erosion slowed in this area due to T-groin project and questioned justification for project
- USACE Claimed Jurisdiction (wetlands)
 - Structures not threatened at this time
- Informal consultation with USFWS: Require new biological opinion for all work on Hideaway

Project Evolution: Current Status

- City pursuing contract with structural engineer
- Conduct Foundation Analysis
- Design Steel Sheet Pile Wall
- Site structure landward of DEP and USACE jurisdictions {between back side of dune and building 6000}



LONG-TERM PROJECT

- Conducted Alternatives Analysis
- Recommendations: Beach Fill Placement with Coastal Structures
 - New T-groin field
 - Permeable groin field

Beach Fill with T-Groins



Beach Fill With Permeable Groins



Scope of Work

- Data Collection
 - Waves and Currents
 - Borrow Areas
 - Topography and Bathymetry
- Numerical Model Study
 - Existing Conditions
 - Beach Fill Only
 - Beach Fill with Structures
- Preliminary Design
- Permitting
- Final Design



SYNERGY WITH COLLIER CREEK DREDGING

- Historical Permits for dredging beach compatible sand with placement on Hideaway
- Analyze additional alternatives with model
- Division of Responsibilities
- Timing and Implementation



Beach Fill with Terminal Groin Extension



CEC File No. 10.175 February 1, 2011

Collier Bay Entrance Channel Emergency Dredging



EMERGENCY CONDITIONS

- Significant Shoaling Measured in Collier Bay Entrance Channel
- Shoal has become Hazard to Navigation
- Safety Concerns for Boating Population on Marco (~ 1/3 of vessels access Gulf)
- Safety Concerns for Transient Vessels
- Damage to Adjacent Waterfront Docks from boat collisions



Navigation Hazards

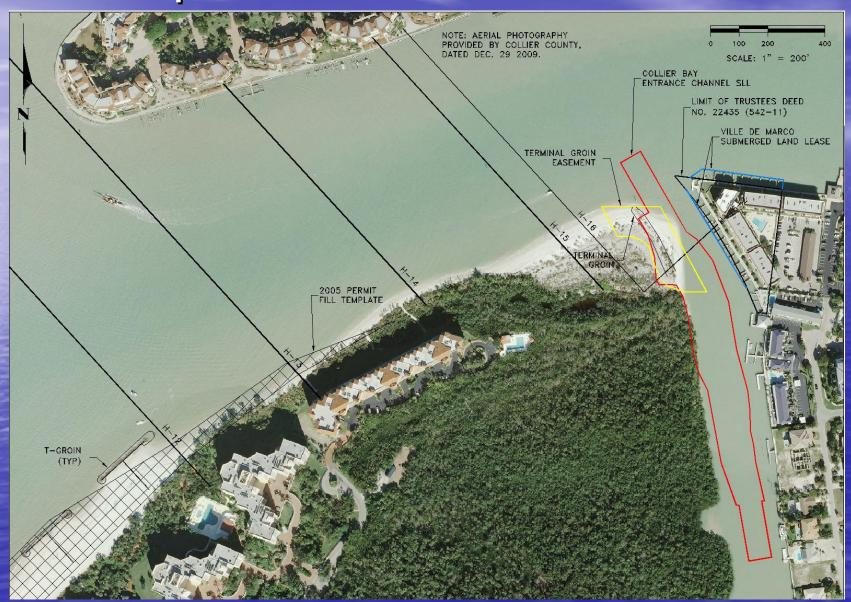
43-foot sailboat forced into pier by currents on flood tide. After impact current moved vessel south to pair of mooring piles. Photos show vessel pinned against mooring piles, unable to power free. Damage to boat and pier.







Project Components

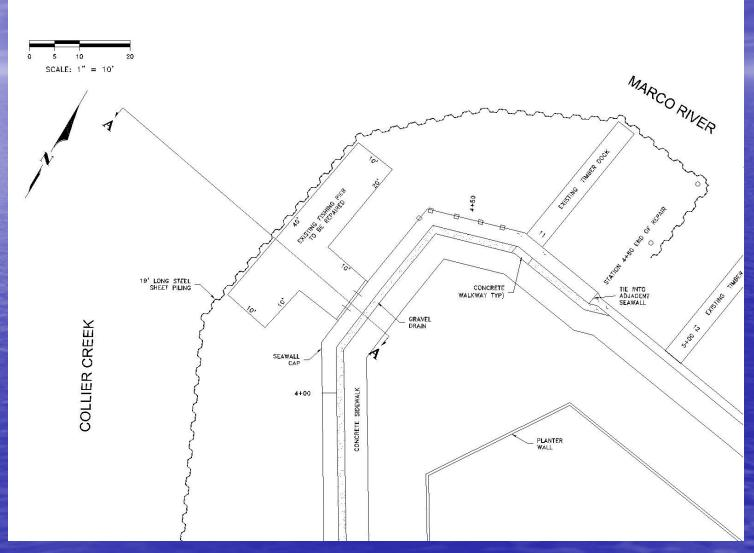


OPPORTUNITIES

- Remove shoal thus remove hazard to navigation
- Reduce current velocities ~ restore boater safety
- Reduce / eliminate damage to adjacent docks from boat collisions
- Reduce scour potential ~ afford opportunity to effect repairs to waterfront infrastructure



2002 Plan View: Seawall, Dock and Fishing Pier Repair



2002 vs 2010 Profile Comparison

