

## U.S. DEPARTMENT OF HOMELAND SECURITY Federal Emergency Management Agency National Flood Insurance Program

## **ELEVATION CERTIFICATE**

OMB No. 1660-0008 Expires February 28, 2009

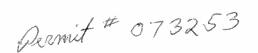
Important: Read the instructions on pages 1-8.

			*	T			
				ON A - PROPER	TY INFORM	ATION	For Insurance Company Use:
A1	. Building Owner's Na	me Richard Bu	ısch				Policy Number
	. Building Street Addr 1 Fairlawn Court	ess (including A	Apt., Unit, Suite, and/o	or Bldg. No.) or P.0	). Route and	Box No.	Company NAIC Number
	City Marco Island	State FL ZI	<b>P Code</b> 34145				
	. Property Description t 13, Block 25, Marco E		Numbers, Tax Parce	l Number, Legal D	escription, et	C.)	,
Δ4	. Building Use (e.g., R	esidential. Non-	Residential. Addition	Accessory etc.)	Residential		A .
	. Latitude/Longitude:				1100100111101		atum: 🗌 NAD 1927 🔀 NAD 198
	. Attach at least 2 pho		building if the Certifi	cate is being used	to obtain flo	od insurance.	
	. Building Diagram Νι . For a building with a		enclosure(s), provide	•	A9. For a l	building with an atta	ached garage, provide:
	a) Square footage of	•	, ,	N/A sq ft	a) Sq	uare footage of atta	iched garage <u>400</u> sq fi
	•	•	in the crawl space o above adjacent grad				d openings in the attached garag bove adjacent grade N/A
	c) Total net area of			N/A sq in		tal net area of flood	• •
		SEC	TION B - FLOOD IN	SURANCE RATI	MAP (FIRI	M) INFORMATION	
	NFIP Community Nan	ne & Community		2. County Name ollier		1	B3. State FL
B4	I. Map/Panel Number	B5. Suffix	B6. FIRM Index	B7. FIRM		B8. Flood	B9. Base Flood Elevation(s)
	12021C0804G	G	Date 11/17/2005	Effective/Rev 11/17/2		Zone(s) AE	(Zone AO, use base flood depti
10.	Indicate the source of	of the Base Floor	d Elevation (BFE) dat	a or base flood de	oth entered i	n Item B9.	
	☐ FIS Profile		☐ Community Deter		her (Describe		
11.	Indicate elevation da	tum used for BF	E in Item B9: 🖂 NG	VD 1929 □ NA	VD 1988	Other (Describe	)
	Is the building locate						-
	Designation Date N	<u>/A</u>	•	☐ CBRS [	OPA	•	
	-	SECTIO	N C - BUILDING EL	EVATION INFOR	RMATION (S	SURVEY REQUIRE	ED)
	Building elevations ar		☐ Construction Drav			r Construction*	
	*A new Elevation Cert		•		•		
	g below according to				KR, AR/A, AR	/AE, AR/A1-A30, AF	MAH, AR/AO. Complete Items C2.
	Benchmark Utilized E		•				
	Conversion/Comment	s <u>N/A</u>					
					(	Check the measurer	nent used.
	Top of bottom floor (ir	cluding baseme	ent, crawl space, or e	nclosure floor)_	8.43 🛭 fee	et 🗌 meters (Puert	o Rico only)
						et	• *
	-		tructural member (V 2			et	- ·
	<ul><li>d) Attached garage (</li><li>e) Lowest elevation</li></ul>	• • •	equipment servicing	7. <u>75 7</u> .43		et 🔲 meters (Puert et 🔲 meters (Puert	
	(Describe type of			the banding 1.30	E2 100	or [] motors (r dore	o ruce omy,
	f) Lowest adjacent (	, -	•	<u>7</u> . <u>22</u>		et _ meters (Puert	• •
,	g) Highest adjacent	(finished) grade	(HAG)	<u>7</u> . <u>53</u>	⊠ fee	et	o Rico only)
		SECTIO	N D - SURVEYOR,	ENGINEER, OR	ARCHITEC	T CERTIFICATION	1 7-26-07
This	s certification is to be vation information. I c	signed and seal	ed by a land surveyor	r, engineer, or arcl	nitect authori	zed by law to certify	y
data	a available.					•	
i un 100	derstand that any fals	e statement may	/ be punishable by fir	ne or imprisonmer	t under 18 U.	S. Code, Section	PLS/# 4582
100							DATE: BIFILDS
X	Check here if commer	nts are provided	on back of form.				
`er	tifier's Name Charles	F Tolton		Licer	se Number 4	1582	NOT VALIDUMLESS SIGNED AND SEALED
							WITH A RAISED FLORIDA
itle	President		Company Name	Charles Tolton an	d Associates, I	nc.	SURVEYOR'S SEAL
3dd	ress 2887 Tamiami Ti	rail East, Suite 5	City Naples	State	FL ZIP Co	ode 34112	arrefrankanska
,	noting /	<i>7</i>	Data 02/47/2009	Tolonhono 220	702 6622		
and the same	Tra CH	ng haming	03/17/201	23	5-793-663	3	
	- /		•	•	•		

the state of the s		
IMPORTANT: In these spaces, copy the correspondi		For Insurance Company Use:
Building Street Address (including Apt., Unit, Suite, and/or E 731 Fairlawn Court	Bldg. No.) or P.O. Route and Box No.	Policy Number
City Marco Island State FL ZIP Code 34145		Company NAIC Number
SECTION D - SURVEYOR, ENG	GINEER, OR ARCHITECT CERTIFICA	ATION (CONTINUED)
Copy both sides of this Elevation Certificate for (1) commun	nity official, (2) insurance agent/compan	ny, and (3) building owner.
Comments C2 e) Airconditioner Slab		
Cha Afl		
Signature	Date 03/17/2008	Chash have if attachments
SECTION E - BUILDING ELEVATION INFORMATIO	ON (SURVEY NOT REQUIRED) FOR	Check here if attachments  ZONE AO AND ZONE A (WITHOUT BFE)
For Zones AO and A (without BFE), complete Items E1-E5. A, B, and C. For Items E1-E4, use natural grade, if available. Che E1. Provide elevation information for the following and che adjacent grade (HAG) and the lowest adjacent grade (I	If the Certificate is intended to support eck the measurement used. In Puerto Reck the appropriate boxes to show whe LAG).	a LOMA or LOMR-F request, complete Sections Rico only, enter meters. other the elevation is above or below the highest
<ul> <li>a) Top of bottom floor (including basement, crawl space)</li> <li>b) Top of bottom floor (including basement, crawl space)</li> <li>E2. For Building Diagrams 6-8 with permanent flood openifloor (elevation C2.b in the diagrams) of the building is</li> </ul>	ce, or enclosure) is	above or  below the HAG.
E3. Attached garage (top of slab) is fee	et 🗌 meters 🔲 above or 🔲 below	the HAG.
E4. Top of platform of machinery and/or equipment service E5. Zone AO only: If no flood depth number is available, is management ordinance? ☐ Yes ☐ No ☐ Unknown		accordance with the community's floodplain
SECTION F - PROPERTY OWN	ER (OR OWNER'S REPRESENTATI	VE) CERTIFICATION
The property owner or owner's authorized representative whissued BFE) or Zone AO must sign here. The statements in	ho completes Sections A, B, and E for Z	Cone A (without a FEMA-issued or community-
Property Owner's or Owner's Authorized Representative's N		
Address	City	State ZIP Code
Signature	Date	Telephone
Comments		
APATION A	OMMI INITY INCORMATION (OPTIC	☐ Check here if attachments
	OMMUNITY INFORMATION (OPTIOn in the community's floodolain materials and in the community is floodolain to the community and in the community is floodolain to the community is fl	NAL)
SECTION G - Control of the local official who is authorized by law or ordinance to address (or E), and G of this Elevation Certificate. Complete the app	minister the community's floodplain ma	NAL) nagement ordinance can complete Sections A, B,
he local official who is authorized by law or ordinance to add	minister the community's floodplain ma plicable item(s) and sign below. Check documentation that has been signed and	NAL) Inagement ordinance can complete Sections A, B, the measurement used in Items G8. and G9. It sealed by a licensed surveyor, engineer, or
the local official who is authorized by law or ordinance to add (or E), and G of this Elevation Certificate. Complete the appoint of the information in Section C was taken from other described architect who is authorized by law to certify elevation below.)  32. A community official completed Section E for a build	minister the community's floodplain ma plicable item(s) and sign below. Check documentation that has been signed and on information. (Indicate the source and ding located in Zone A (without a FEMA	NAL) inagement ordinance can complete Sections A, B, the measurement used in Items G8. and G9. d sealed by a licensed surveyor, engineer, or d date of the elevation data in the Comments areaissued or community-issued BFE) or Zone AO.
The local official who is authorized by law or ordinance to address (or E), and G of this Elevation Certificate. Complete the appoint of the information in Section C was taken from other darchitect who is authorized by law to certify elevation below.)	minister the community's floodplain ma plicable item(s) and sign below. Check documentation that has been signed and on information. (Indicate the source and ding located in Zone A (without a FEMA	NAL) inagement ordinance can complete Sections A, B, the measurement used in Items G8. and G9. d sealed by a licensed surveyor, engineer, or d date of the elevation data in the Comments areaissued or community-issued BFE) or Zone AO.
the local official who is authorized by law or ordinance to add (or E), and G of this Elevation Certificate. Complete the appoint of the information in Section C was taken from other described architect who is authorized by law to certify elevation below.)  32. A community official completed Section E for a build	minister the community's floodplain ma plicable item(s) and sign below. Check documentation that has been signed and on information. (Indicate the source and ding located in Zone A (without a FEMA and for community floodplain management	NAL) inagement ordinance can complete Sections A, B, the measurement used in Items G8. and G9. d sealed by a licensed surveyor, engineer, or d date of the elevation data in the Comments areaissued or community-issued BFE) or Zone AO.
the local official who is authorized by law or ordinance to add (or E), and G of this Elevation Certificate. Complete the appoint of the information in Section C was taken from other of architect who is authorized by law to certify elevation below.)  2. A community official completed Section E for a build of the following information (Items G4G9.) is provided.	minister the community's floodplain map plicable item(s) and sign below. Check documentation that has been signed and on information. (Indicate the source and ding located in Zone A (without a FEMA and for community floodplain management	NAL) Inagement ordinance can complete Sections A, B, the measurement used in Items G8. and G9. It sealed by a licensed surveyor, engineer, or a date of the elevation data in the Comments area ressued or community-issued BFE) or Zone AO. Int purposes.
the local official who is authorized by law or ordinance to add (or E), and G of this Elevation Certificate. Complete the app of the information in Section C was taken from other of architect who is authorized by law to certify elevation below.)  52. A community official completed Section E for a build of the following information (Items G4G9.) is provided the G4. Permit Number  G5. Date Permit Issue	minister the community's floodplain maplicable item(s) and sign below. Check documentation that has been signed and information. (Indicate the source and ding located in Zone A (without a FEMA of for community floodplain management Geometric Geom	NAL) Inagement ordinance can complete Sections A, B, the measurement used in Items G8. and G9. It diseased by a licensed surveyor, engineer, or didate of the elevation data in the Comments area elevation community-issued BFE) or Zone AO. In the purposes. It cate Of Compliance/Occupancy Issued
the local official who is authorized by law or ordinance to add (or E), and G of this Elevation Certificate. Complete the app of the information in Section C was taken from other of architect who is authorized by law to certify elevation below.)  62. A community official completed Section E for a build of the following information (Items G4G9.) is provided G4. Permit Number  65. Date Permit Issue G7. This permit has been issued for:	minister the community's floodplain maplicable item(s) and sign below. Check documentation that has been signed and information. (Indicate the source and ding located in Zone A (without a FEMA and for community floodplain management Geometric Geo	NAL) Inagement ordinance can complete Sections A, B, the measurement used in Items G8. and G9. It sealed by a licensed surveyor, engineer, or didate of the elevation data in the Comments area described or community-issued BFE) or Zone AO. Int purposes. It state Of Compliance/Occupancy Issued
the local official who is authorized by law or ordinance to add (or E), and G of this Elevation Certificate. Complete the app and I have information in Section C was taken from other of architect who is authorized by law to certify elevation below.)  62. A community official completed Section E for a build and I have information (Items G4G9.) is provided and I have information (Items G4G9.) information (I	minister the community's floodplain maplicable item(s) and sign below. Check documentation that has been signed and information. (Indicate the source and ding located in Zone A (without a FEMA and for community floodplain management Geometric Geo	NAL) Inagement ordinance can complete Sections A, B, the measurement used in Items G8. and G9. It diseased by a licensed surveyor, engineer, or didate of the elevation data in the Comments area elevation community-issued BFE) or Zone AO. In the purposes. It cate Of Compliance/Occupancy Issued
The local official who is authorized by law or ordinance to add (or E), and G of this Elevation Certificate. Complete the app and G of this Elevation Certificate. Complete the app and G of this Elevation C was taken from other of architect who is authorized by law to certify elevation below.)  62. A community official completed Section E for a build and G of the following information (Items G4G9.) is provided G4. Permit Number  63. Date Permit Issue G5. Date Permit Issue G6. This permit has been issued for:  64. Revenue G7. This permit has been issued for:  65. Date Permit Issue G7. This permit has been issued for:  66. BFE or (in Zone AO) depth of flooding at the building site:	minister the community's floodplain maplicable item(s) and sign below. Check documentation that has been signed and on information. (Indicate the source and ding located in Zone A (without a FEMA of for community floodplain management Geometric G	NAL) Inagement ordinance can complete Sections A, B, the measurement used in Items G8. and G9. It diseased by a licensed surveyor, engineer, or didate of the elevation data in the Comments area elevation community-issued BFE) or Zone AO. In the purposes. It cate Of Compliance/Occupancy Issued

OR B.D. - NO flood vents - mech . eg below BFE 4-9-08

Comments



## **Building Photographs**Continuation Page

-	For Insurance Company
	Use:
ite and/an Dida No Van D.O. Doute and Boy No	Policy Number

Building Street Address (including Apt., Unit, Suite, and/or Bldg. No.) or P.O. Route and Box No. 731 Fairlawn Court


Policy Number

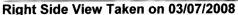
City Marco Island State FL ZIP Code 34145

Company NAIC Number

If submitting more photographs than will fit on the preceding page, affix the additional photographs below. Identify all photographs with: date taken; "Front View" and "Rear View"; and, if required, "Right Side View" and "Left Side View."










## **Building Photographs**

See Instructions for Item A6.

	Use:
Building Street Address (including Apt., Unit, Suite, and/or Bldg. No.) or P.O. Route and Box No. 731 Fairlawn Court	Policy Number
City Marco Island State FL ZIP Code 34145	Company NAIC Number

If using the Elevation Certificate to obtain NFIP flood insurance, affix at least two building photographs below according to the instructions for Item A6. Identify all photographs with: date taken; "Front View" and "Rear View"; and, if required, "Right Side View" and "Left Side View." If submitting more photographs than will fit on this page, use the Continuation Page, following.

Front View Taken on 03/07/2008



Rear View Taken on 03/07/2008

