Important: Follow the instructions on pages 1-9.

Copy all pages of this Elevation Certificate and all attachments for (1) community official, (2) insurance agent/company, and (3) building owner.

SECTION A – PROPERTY INFORMATION FOR INSURANCE COMPANY L				
A1. Building Owner's Name R.K. Reiman Construction, Inc.	Policy Number:			
 A2. Building Street Address (including Apt., Unit, Suite, and/or Bldg. No.) or P.O. Route and Box No. 1151 Vernon Place 	Company NAIC Number:			
	ZIP Code			
City State Marco Island Florida	34145			
A3. Property Description (Lot and Block Numbers, Tax Parcel Number, Legal Description, etc.) Parcel No. 64611880008, as recorded in OR Book 5126 at Page 3592, Collier County, Florida				
A4. Building Use (e.g., Residential, Non-Residential, Addition, Accessory, etc.) Residential				
A5. Latitude/Longitude: Lat. N25°58'18.34" Long. W81°43'46.75" Horizontal Datum	n: 🗌 NAD 1927 🛛 NAD 1983			
A6. Attach at least 2 photographs of the building if the Certificate is being used to obtain flood insur-	ance.			
A7. Building Diagram Number 1B				
A8. For a building with a crawlspace or enclosure(s):				
a) Square footage of crawlspace or enclosure(s) 0 sq ft				
b) Number of permanent flood openings in the crawlspace or enclosure(s) within 1.0 foot above	adjacent grade 0			
c) Total net area of flood openings in A8.b sq in				
d) Engineered flood openings? 🗌 Yes 🔀 No				
A9. For a building with an attached garage:				
a) Square footage of attached garage727 sq ft				
b) Number of permanent flood openings in the attached garage within 1.0 foot above adjacent	grade 4			
c) Total net area of flood openings in A9.b 512* sq in				
d) Engineered flood openings? X Yes No				
SECTION B – FLOOD INSURANCE RATE MAP (FIRM) INFORMA	TION			
	B3. State			
B1. NFIP Community Name & Community NumberB2. County NameB3. StateCITY OF MARCO ISLAND120426COLLIERFlorida				
B4. Map/Panel B5. Suffix B6. FIRM Index Date B7. FIRM Panel Effective/ Revised Date B8. Flood Zone(s	 B9. Base Flood Elevation(s) (Zone AO, use Base Flood Depth) 			
12021C0826 H 05/16/2012 05/16/2012 X500 / AE	8			
B10. Indicate the source of the Base Flood Elevation (BFE) data or base flood depth entered in Item B9:				
☐ FIS Profile ⊠ FIRM ☐ Community Determined ☐ Other/Source:				
B11. Indicate elevation datum used for BFE in Item B9: 🗌 NGVD 1929 🛛 NAVD 1988 🔲 Other/Source:				
B12. Is the building located in a Coastal Barrier Resources System (CBRS) area or Otherwise Protected Area (OPA)? 🗌 Yes 🛛 No				
Designation Date:				

ELEVATION CERTIFICATE	OMB No. 1660-0008 Expiration Date: November 30, 2018		
IMPORTANT: In these spaces, copy the correspo	FOR INSURANCE COMPANY USE		
Building Street Address (including Apt., Unit, Suite, a 1151 Vernon Place	Policy Number:		
City Marco Island	State Florida	ZIP Code 34145	Company NAIC Number
SECTION C – BUILDIN	G ELEVATION INFO	ORMATION (SURVEY	REQUIRED)
	truction Drawings*	Building Under Cons	
*A new Elevation Certificate will be required w	Ū		
C2. Elevations – Zones A1–A30, AE, AH, A (with I Complete Items C2.a–h below according to th	BFE), VE, V1–V30, V	(with BFE), AR, AR/A, A	AR/AE, AR/A1–A30, AR/AH, AR/AO. erto Rico only, enter meters.
Benchmark Utilized: AA7622	Vertical	Datum: NAVD88	
Indicate elevation datum used for the elevation		h) below.	
☐ NGVD 1929 ⊠ NAVD 1988 ☐ C Datum used for building elevations must be the			
Datum used for building elevations must be the	e same as that used r	or the BFE.	Check the measurement used.
a) Top of bottom floor (including basement, cr	awlspace, or enclosu	re floor)9. 3	X feet D meters
b) Top of the next higher floor		N/A	
c) Bottom of the lowest horizontal structural m	ember (V Zones only) <u> </u>	X feet meters
d) Attached garage (top of slab)		<u> </u>	X feet meters
 e) Lowest elevation of machinery or equipmen (Describe type of equipment and location in 	nt servicing the buildir Comments)	ng <u> </u>	X feet meters
f) Lowest adjacent (finished) grade next to bu	ilding (LAG)	<u> </u>	X feet meters
g) Highest adjacent (finished) grade next to b	uilding (HAG)	<u> </u>	X feet meters
 h) Lowest adjacent grade at lowest elevation structural support 	of deck or stairs, inclu	ding <u>N/A</u> .	X feet meters
SECTION D – SURVE	YOR, ENGINEER, C	R ARCHITECT CERT	IFICATION
This certification is to be signed and sealed by a lat I certify that the information on this Certificate repre- statement may be punishable by fine or imprisonme	sents my best efforts	to interpret the data ava	by law to certify elevation information. <i>ilable. I understand that any false</i>
Were latitude and longitude in Section A provided b	y a licensed land sur	veyor? 🛛 Yes 🗌 No	
Certifier's Name John Pacetti	License Numb 6916	ber	D ARE TO
Title	0910		
Professional Surveyor and Mapper			11/2 0 14 4
Company Name Marco Surveying & Mapping, LLC			A PA
Address 3825 Beck Boulevard, Suite 725			1,0,1
City Naples	State Florida	ZIP Code 34114	1 2:00 N
Signature	Date 06/13/2018	Telephone (239) 389-0026	
Copy all pages of this Elevation Certificate and all atta	chments for (1) comm	unity official, (2) insurance	e agent/company, and (3) building owner.
Comments (including type of equipment and locatio A9a Square footage was derived from the construct certified to cover 200 ft ² each for a total net flood co	ion plans. A9c There	are 4 engineered flood	vents, Smart Vent Model #1540-520, vation. C2e is the A/C pad (N. side).
WO#18-359 tq/t8; FB164; PG54; 06/13/2018			

ELEVATION CERTIFICATE			OMB No. 1660-0 Expiration Date:	0008 November 30, 2018	
IMPORTANT: In these spaces, copy the corresponding information from Section A.				FOR INSURANCE COMPANY USE	
Building Street Address (including Apt., Unit, Suite, 1151 Vernon Place	and/or Bldg. No.) o	or P.O. Route and Box No.	Policy Number:		
City Marco Island	State Florida	ZIP Code 34145	Company NAIC	Number	
	I SECTION E – BUILDING ELEVATION INFORMATION (SURVEY NOT REQUIRED) FOR ZONE AO AND ZONE A (WITHOUT BFE)				
For Zones AO and A (without BFE), complete Items complete Sections A, B,and C. For Items E1–E4, us enter meters.					
E1. Provide elevation information for the following a the highest adjacent grade (HAG) and the lower a) Top of bottom floor (including basement,			ther the elevation is a	above or below	
crawlspace, or enclosure) is b) Top of bottom floor (including basement,			_	below the HAG.	
crawlspace, or enclosure) is E2. For Building Diagrams 6–9 with permanent floo	d openings provide			below the LAG.	
the next higher floor (elevation C2.b in the diagrams) of the building is	· _		_	below the HAG.	
E3. Attached garage (top of slab) is	· •: -	feet 🗌 me	eters 🔲 above or	below the HAG.	
E4. Top of platform of machinery and/or equipment servicing the building is	·	feet 🗌 me	eters 🗌 above or	below the HAG.	
E5. Zone AO only: If no flood depth number is avai floodplain management ordinance?		he bottom floor elevated in nown. The local official mu			
SECTION F – PROPERTY C	WNER (OR OWN	ER'S REPRESENTATIVE)	CERTIFICATION		
The property owner or owner's authorized represen community-issued BFE) or Zone AO must sign here	tative who complete . The statements in	es Sections A, B, and E for Sections A, B, and E are	Zone A (without a Fl correct to the best of	EMA-issued or my knowledge.	
Property Owner or Owner's Authorized Representat	ive's Name				
Address		City	State	ZIP Code	
Signature		Date	Telephone		
Comments					
			Check he	ere if attachments.	

ELEVATION CERTIFICATE			OMB No. 1660-0008 Expiration Date: November 30, 2018
IMPORTANT: In these spaces, copy the corre	FOR INSURANCE COMPANY USE		
Building Street Address (including Apt., Unit, St 1151 Vernon Place			
City	State	ZIP Code	Company NAIC Number
Marco Island	Florida	34145	
SECTIO	N G – COMMUNITY I	NFORMATION (OPTIO	NAL)
The local official who is authorized by law or or Sections A, B, C (or E), and G of this Elevation used in Items G8–G10. In Puerto Rico only, en	Certificate. Complete t	he community's floodpla he applicable item(s) a	ain management ordinance can complete nd sign below. Check the measurement
G1. The information in Section C was tak engineer, or architect who is authoriz data in the Comments area below.)	en from other documen ed by law to certify elev	ntation that has been sig vation information. (Indi	gned and sealed by a licensed surveyor, cate the source and date of the elevation
G2. A community official completed Secti or Zone AO.	on E for a building loca	ted in Zone A (without a	a FEMA-issued or community-issued BFE)
G3. The following information (Items G4–	G10) is provided for co	mmunity floodplain ma	nagement purposes.
G4. Permit Number	G5. Date Permit Issu	led	G6. Date Certificate of Compliance/Occupancy Issued
SF-17-00508			
G7. This permit has been issued for:	New Construction	Substantial Improvem	ent
G8. Elevation of as-built lowest floor (including of the building:	g basement)	[feet meters Datum
G9. BFE or (in Zone AO) depth of flooding at	the building site:	[feet meters Datum
G10. Community's design flood elevation:	13 	[feet meters Datum
Local Official's Name City of Marco Island		Title Floodplain	Coordinator
Community Name		Telephone	
Signature		Date	
Comments (including type of equipment and lo	cation, per C2(e), if app	olicable)	
REVIE	NFD		
		am, Jun 25, 201	8
			Check here if attachments.

BUILDING PHOTOGRAPHS

Continuation Page

OMB No. 1660-0008 Expiration Date: November 30, 2018

IMPORTANT: In these spaces, copy the corresponding information from Section A. Building Street Address (including Apt., Unit, Suite, and/or Bldg. No.) or P.O. Route and Box No. 1151 Vernon Place			FOR INSURANCE COMPANY USE Policy Number:	
Marco Island	Florida	34145		

If submitting more photographs than will fit on the preceding page, affix the additional photographs below. Identify all photographs with: date taken; "Front View" and "Rear View"; and, if required, "Right Side View" and "Left Side View." When applicable, photographs must show the foundation with representative examples of the flood openings or vents, as indicated in Section A8.



Photo Five Caption Side (S.) View, 06/13/2018




Photo Six Caption Rear View, 06/13/2018

BUILDING PHOTOGRAPHS

See Instructions for Item A6.

OMB No. 1660-0008 Expiration Date: November 30, 2018

IMPORTANT: In these spaces, copy the corresponding information from Section A.			FOR INSURANCE COMPANY USE	
Building Street Address (including Apt., Unit, Suite, and/or Bldg. No.) or P.O. Route and Box No. 1151 Vernon Place			Policy Number:	
City	State	ZIP Code	Company NAIC Number	
Marco Island	Florida	34145		

If using the Elevation Certificate to obtain NFIP flood insurance, affix at least 2 building photographs below according to the instructions for Item A6. Identify all photographs with date taken; "Front View" and "Rear View"; and, if required, "Right Side View" and "Left Side View." When applicable, photographs must show the foundation with representative examples of the flood openings or vents, as indicated in Section A8. If submitting more photographs than will fit on this page, use the Continuation Page.



Photo One Caption Front View, 06/13/2018



Photo Two Caption Vent View, 06/13/2018

BUILDING PHOTOGRAPHS

Continuation Page

OMB No. 1660-0008 Expiration Date: November 30, 2018

IMPORTANT: In these spaces, copy the corresponding information from Section A. Building Street Address (including Apt., Unit, Suite, and/or Bldg. No.) or P.O. Route and Box No. 1151 Vernon Place			FOR INSURANCE COMPANY USE Policy Number:	
Marco Island	Florida	34145		

If submitting more photographs than will fit on the preceding page, affix the additional photographs below. Identify all photographs with: date taken; "Front View" and "Rear View"; and, if required, "Right Side View" and "Left Side View." When applicable, photographs must show the foundation with representative examples of the flood openings or vents, as indicated in Section A8.




Photo Three Caption A/C View, 06/13/2018




Photo Four Caption Side (N.) View, 06/13/2018